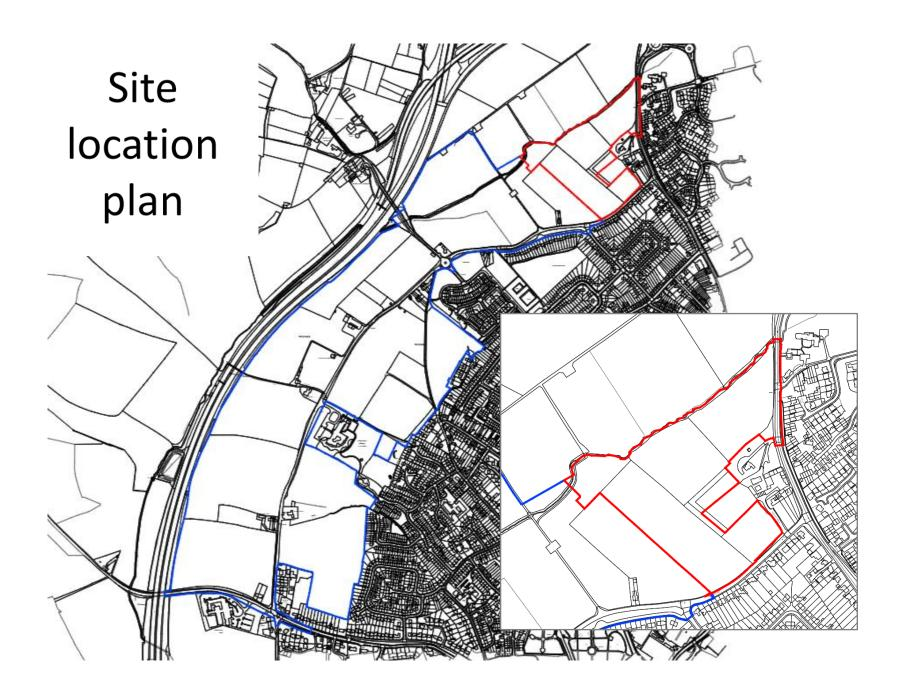
23/00869/REM

Resubmission of Reserved Matters Application of Phase 1 (21/01626/REM), 149 residential units on land abutting Stourbridge Road/Perryfields Road, which is in line with the Outline Planning Permission for 1,300 dwellings (application reference 16/0335) allowed at appeal under reference APP/ P1805/W/20/3265948. The Reserved Matters application seeks consent in line with condition 1 for detailed matters of appearance, landscaping, layout, and scale.

Land At, Perryfields Road, Bromsgrove

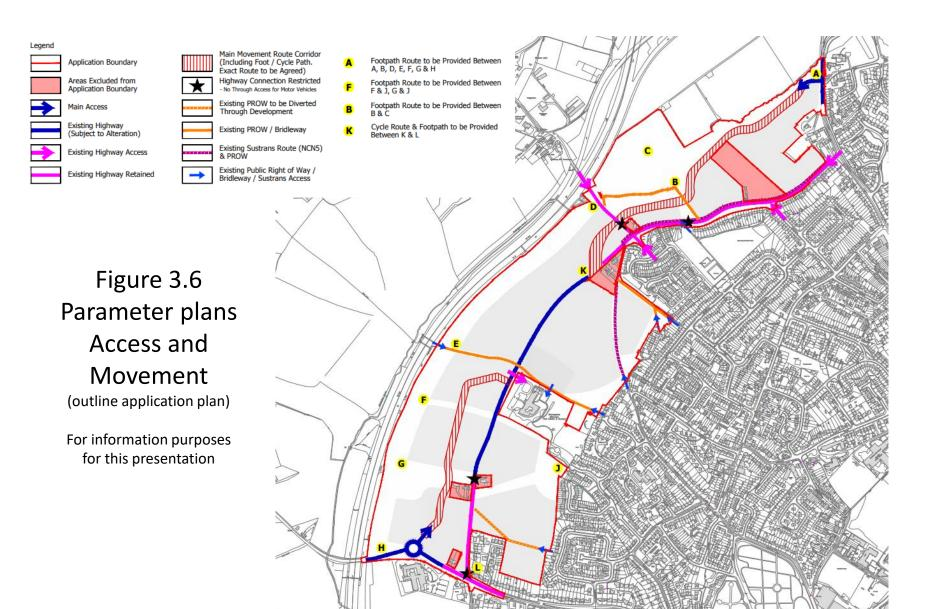
Recommendation: MINDED to APPROVE Reserved Matters and that DELEGATED POWERS be granted to the Head of Planning, Regeneration and Leisure to agree the final scope and detailed wording and numbering of conditions as set out in the report.



Site layout plan

MIX BREAK DOWN	
PRIVATE	UNITS
1 Bed	0
2 Bed	5
3 Bed	56
4 Bed +	46
Total	107
AFFORDABI	UNITS
1 Bed	0
2 Bed	27
3 Bed	13
4 Bed	2
Total	42
Total	UNITS
Private	107
Affordable	42
Total	149







Appeal Decisions

Inquiry Held on 25-28 May and 1 June 2021 Site visits made on 20 May and 29 May 2021

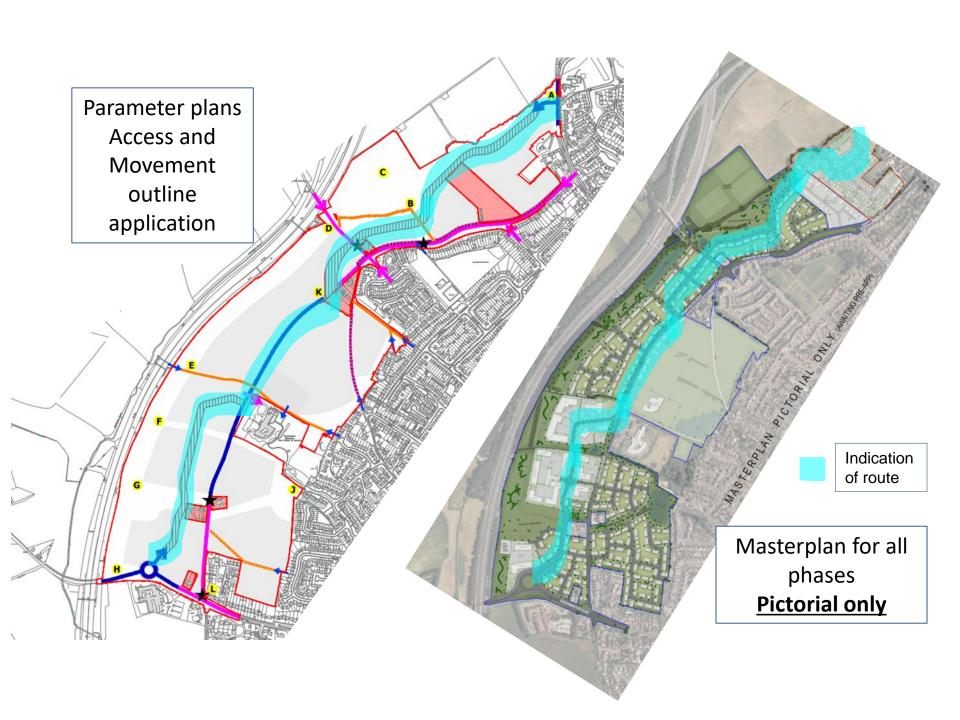
by Mike Worden BA (Hons) DipTP MRTPI

an Inspector appointed by the Secretary of State

Decision date: 5th August 2021

Appeal A Appeal Ref: APP/P1805/W/20/3265948 Land at Perryfields Road, Bromsgrove

- The appeal is made under section 78 of the Town and Country Planning Act 1990 against a failure to give notice within the prescribed period of a decision on an application for outline planning permission.
- The appeal is made by Taylor Wimpey UK Ltd against Bromsgrove District Council.
- The application Ref 16/0335/OUT, is dated 23 March 2016.
- The development proposed is outline application for the phased development of up to 1300 dwellings (C3); up to 200 unit extra care facility (C2/C3); up to 5ha of employment (B1); mixed use local centre with retail and community facilities (A1, A2, A3, A4, A5, D1); first School; open space; recreational areas and sports pitches; associated services and infrastructure (including sustainable drainage, acoustic barrier); with matters of appearance, landscaping, layout and scale (including internal roads) being indicative and reserved for future consideration, except for details of the means of access to the site from both Kidderminster and Stourbridge Road, with associated highway works (including altered junctions at Perryfields Road/Kidderminster Road and Perryfields Road/Stourbridge Road) submitted for consideration at this stage.
 - 27. A spine road would run through the site and would be designed for speeds of 20mph in order to create an environment conducive to cycling and walking. This is consistent with the Local Plan transport policies for the site and for the district as a whole in seeking good design and to create more opportunities for sustainable transport.





Street scenes









STREET SCENE C-C

Street scenes







STREET SCENE F-F







Sample of housetypes



FRONT ELEVATION END/SEMI DETACHED



SIDE ELEVATION GABLE END (RIGHT)



END/SEMI DETACHED

REAR ELEVATION

UNICENAG WOODS

GROUND PLOOR PLAN (END)

FIRST FLOOR PLAN (DND)

ETA 21 - AVONSFORD (AVO) CENTRAL

1:100@A3

PHASE 1, PERRYFIELDS ROAD, BROMSGROVE Taylor Wimpey



FRONT ELEVATION END/SEMI DETACHED



SIDE ELEVATION END/SEMI DETACHED



REAR ELEVATION END/SEMI DETACHED



GROUND FLOOR PLAN (END/SEMI)





FIRST PLOOR PLAN (END/SEMI)

ETA 32 - BRAMBLEFORD (BRAM) GREEN EDGE





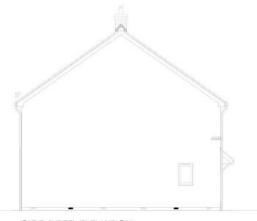
DETACHED



SIDE (RIGHT) ELEVATION DETACHED



REAR ELEVATION DETACHED



SIDE (LEFT) ELEVATION DETACHED



GROUND FLOOR PLAN (DETACHED)



FIRST FLOOR PLAN (DETACHED)



PHASE 1, PERRYFIELDS ROAD, BROMSGROVE

ETA 41 - AYLEFORD (AYL) CORE 1:100@A3

© This drawing and the building works depicted are the copyright of Taylor Wimpey North Midland and may not be reproduced or amended except by written permission. No liability will be accepted for amendments made by other persons.



FRONT ELEVATION END/SEMI DETACHED (Plot 93 only)



SIDE ELEVATION END/SEMI DETACHED



REAR ELEVATION END/SEMI DETACHED



GROUND FLOOR PLAN (END/SEMI)





ETA 32 - BRAMBLEFORD (BRAM) CENTRAL RENDER




PHASE 1, PERRYFIELDS ROAD, BROMSGROVE



FRONT ELEVATION DETACHED



SIDE ELEVATION DETACHED



REAR ELEVATION DETACHED



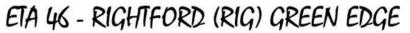
SIDE ELEVATION DETACHED



GROUND PLOOR PLAN



FIRST FLOOR PLAN







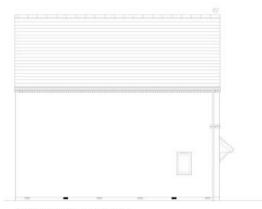
FRONT ELEVATION DETACHED



SIDE (RIGHT) ELEVATION DETACHED



REAR ELEVATION DETACHED



SIDE (LEFT) ELEVATION DETACHED



GROUND FLOOR FLAN (DETACHED)



FIRST FLOOR PLAN (DETACHED)

ETA 41 - AYLEFORD (AYL) CENTRAL





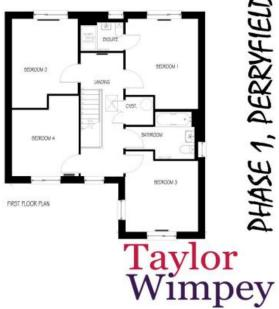
ETB 32 - OWLTON (OWL) GREEN EDGE





DETACHED





PHASE 1, PERRYFIELDS ROAD, BROMSGROVE

ETG 42 - CORKHAM (COR) CENTRAL RENDER

1:100@A3


© This drawing and the building works depicted are the copyright of Taylor Wimpey North Midland and may not be reproduced or amended except by written permission. No liability will be accepted for amendments made by other persons.



SIDE (LEFT) ELEVATION DETACHED

FRONT ELEVATION DETACHED

SIDE (RIGHT) ELEVATION DETACHED






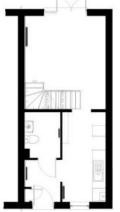


REAR ELEVATION DETACHED

ETT 31 - AYNESDALE (AYN) GREEN EDGE







GROUND FLOOR FLAN



ETAP 21 - HAWTHSTEAD (HAW) CORE

1.400@47

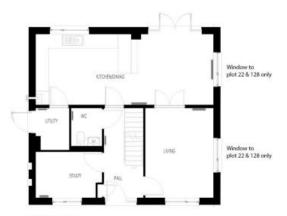
Taylor Wimpey

PHASE 1, PERRYFIELDS ROAD, BROMSGROVE Taylor Wimpey









GROUND FLOOR FLAN



TIRST FLOOR FLAN

ETA 46 - RIGHTFORD (RIG) CENTRAL

1:100@A3

© This drawing and the building works depicted are the copyright of Taylor Wimpey North Midland and may not be reproduced or amended except by written permission. No liability will be accepted for amendments made by other persons.



FRONT ELEVATION DETACHED



SIDE ELEVATION DETACHED



REAR ELEVATION DETACHED



DETACHED SOURCE AND SO



1:100@A3



Taylor Wimpey

ETG 31 - BYRNEHAM (BYR) GREEN EDGE





FRONT ELEVATION END/SEMI DETACHED

SIDE (RIGHT) ELEVATION END/SEMI DETACHED



END/SEMI DETACHED





FIRST FLOOR PLAN /FND/SEMI-DETACHEDI

CROLINO FLOOR PLAN PRIOSPMLOFFACHED

DETACHED

ETT 41 - PLUMDALE (PLU) CORE 1

1:100@A

Taylor Wimpey

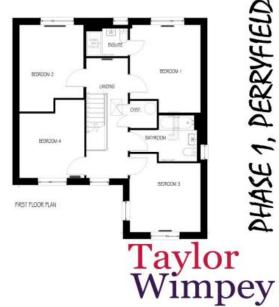


FRONT ELEVATION SIDE (LEFT) ELEVATION DETACHED DETACHED

REAR ELEVATION DETACHED





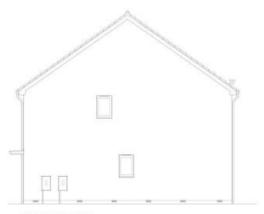


ETG 42 - CORKHAM (COR) GREEN EDGE

@ This drawing and the building works depicted are the copyright of Taylor Wimpey North Midland and may not be reproduced or amended except by written permission. No liability will be accepted for amendments made by other persons.



FRONT ELEVATION END/SEMI DETACHED



SIDE ELEVATION END/SEMI DETACHED



REAR ELEVATION END/SEMI DETACHED



GROUND FLOOR PLAN (END/SEMI)



FIRST PLOOR PLAN (ENDISEMI)

ETAP 31 - MILNSTEAD (MIL) CORE










FRONT ELEVATION DETACHED

SIDE ELEVATION (RIGHT) DETACHED

REAR ELEVATION DETACHED



SIDE ELEVATION (LEFT) DETACHED



GROUND FLOOR PLAN



FIRST FLOOR PLAN

ETT 32 - CARRDALE (CAR) GREEN EDGE





FRONT ELEVATION END/SEMI-DETACHED



SIDE (RIGHT) ELEVATION END/SEMI-DETACHED



REAR ELEVATION END/SEMI-DETACHED





1:100@A3




C This drawing and the building works depicted are the copyright of Taylor Wimpey North Midland and may not be reproduced or amended except by written permission. No liability will be accepted for amendments made by other persons.







SEMI



FRONT ELEVATION END/SEMI

SIDE ELEVATION GABLE END (RIGHT)

REAR ELEVATION END/SEMI



FRONT ELEVATION

GROUND FLOOR PLAN


B2 GREEN EDGE

1:100@A3


REV B REV A













1:100@A3

Taylor Wimpey

Informal footpath route alongside Battlefield Brook



Informal footpath route alongside Battlefield Brook



Open space area and footpath links adjacent to Perryfields Road

